





UNCLASSIFIED

(U) HORN OF AFRICA/GULF OF GUINEA/ SOUTHEAST ASIA: Piracy Analysis and Warning Weekly (PAWW) Report for 3 - 9 January 2019

9 January 2019

(U) Table of Contents

- 1. (U) Horn of Africa Piracy Events Over the Past Week
- 2. (U) Horn of Africa Weather Forecast for 10 16 January 2019 and Graphic Aid to 10 Day Weather Conditions and Small Boat Operations Capabilities
- 3. (U) Gulf of Guinea Piracy Events Over the Past Week
- 4. (U) Gulf of Guinea Weather Forecast for 10 16 January 2019
- 5. (U) Southeast Asia Piracy Events Over the Past Week
- 6. (U) Southeast Asia Weather Forecast for 10 16 January 2019
- 7. (U) Appendix

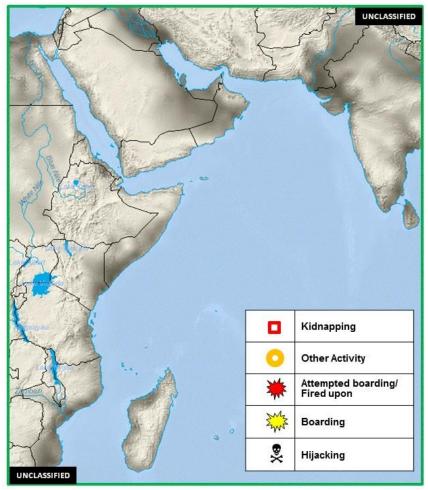
1. (U) Horn of Africa - Piracy Events Over the Past Week

(U) Pirate and maritime crime activity in East Africa waters is at a low level. No piracy incidents were reported this past week.

A. (U) Details:

- (U) Vessels Hijacked: No incidents to report.
- (U) Vessels Boarded: No incidents to report.
- (U) Vessels Fired Upon/Attempted Boardings: No incidents to report.
- (U) Other Activity: No incidents to report.

B. (U) Incident Disposition:



(U) Figure 1. Horn of Africa Piracy and Maritime Crime Activity, 3 - 9 January 2019

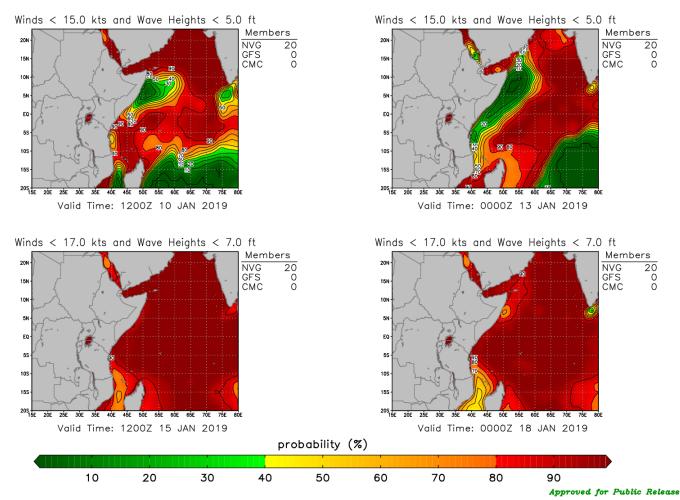
C. (U) Tabulated Data for Horn of Africa Activity

UNCLASSIFIED											
(U) Table 1. (U) Summary of Horn of Africa Piracy Events											
Hijacked	0	0	0	0	0	0	2	0	0		
Boarding	0	0	0	0	0	0	1	0	0		
Fired Upon/Attempted Boarding	0	0	0	0	0	2	3	1	0		
Total	0	0	0	0	0	2	6	1	0		

UNCLASSIFIED

- (U) Table 1 is a summary of piracy events that have occurred this week, this month, and current/prior years. Note: The above statistics do not include regional dhows/fishing vessels that were hijacked. Hijacked dhows are frequently used as motherships by pirates and released without a ransom being paid.
- 2. (U) Weather Forecast for 10 16 January 2019 and Graphic Aids to 10-Day Weather Conditions and Small Boat Operations Capabilities
- (U) Horn of Africa Weather Forecast for 10 16 January 2019
- **A. (U) NORTHERN ARABIAN SEA:** Northeast winds of 10 15 knots, with seas of 3 5 feet. **EXTENDED FORECAST:** Northeast winds of 10 15 knots, with seas of 3 5 feet.
- **B. (U) GULF OF OMAN:** Northwest winds of 5 10 knots, and seas of 1 3 feet in the western section of the Gulf; with northwest winds of 5 10 knots, and seas of 2 4 feet in the eastern section of the Gulf. **EXTENDED FORECAST:** Southeast-winds of 10 15 knots, and seas of 3 5 feet in the western section of the Gulf; with southeast winds of 10 15 knots, and seas of 2 4 feet in the eastern section of the Gulf.
- **C. (U) GULF OF ADEN:** East-northeast-winds of 10 15 knots, and seas of 2 4 feet in the western section of the Gulf, with east-northeast winds of 10 15 knots, and seas of 2 4 feet in the eastern section of the Gulf. **EXTENDED FORECAST:** East-northeast winds of 10 15 knots, gusting to 20 knots, and seas of 3 5 feet in the western section of the Gulf; with east-northeast winds of 10 15 knots, gusting to 20 knots, and seas of 4 6 feet in the eastern section of the Gulf.
- **D. (U) SOMALI COAST:** Northeast winds of 10 15 knots, and seas of 5 7 feet in the northern section of the coastline; with northeast winds of 15 20 knots, and seas of 5 7 feet in the southern section of the coastline. **EXTENDED FORECAST:** Northeast winds of 15 20 knots, and seas of 5 7 feet in the northern section of the coastline; with northeast winds of 10 15 knots, and seas of 4 6 feet in the southern section of the coastline.
- **E. (U) CENTRAL AFRICAN COAST/INDIAN OCEAN:** Northerly winds of 10 15 knots, and seas of 4 6 feet. **EXTENDED FORECAST:** Northeast winds of 10 15 knots, and seas of 3 5 feet.
- **F. (U) MOZAMBIQUE CHANNEL:** Northwest winds of 15 20 knots, and seas of 5 7 feet in the northern Channel; with southwest winds of 15 20 knots, and seas of 7 9 feet in the southern Channel. **EXTENDED FORECAST:** Southerly winds of 10 15 knots, and seas of 4 6 feet in the northern Channel; with southerly winds of 10 15 knots, and seas of 5 7 feet in the southern Channel.
- **G. (U) SURFACE CURRENTS:** The northern Arabian Sea and Gulf of Aden currents are variable with most areas having an average speed of 1 knot. The Mozambique Channel currents are variable having an average speed of 2 knots. Currents' speed along the Somali Basin are northeasterly averaging between 2 3 knots.
- **H. (U) SYNOPTIC DISCUSSION:** High pressure dominates the weather pattern over the region producing mostly clear skies with isolated area of thunderstorm activity. Expect increased localized wind flow through the Strait of Hormuz due to funneling effects and occasional shamal winds across the Arabian Gulf.

10-Day Piracy Small Boat Operations Weather Forecast, DTG: 2019010800



(U) Figure 2. Ten-Day Piracy Small Boat Operations Weather Forecast (Graphic courtesy of the Fleet Numerical Meteorology and Oceanography Center, FNMOC)

(U) In the graphic above, green shading represents a reduced likelihood of pirate activity while red represents an increased likelihood of pirate activity.

3. (U) Gulf of Guinea - Piracy Events Over the Past Week

(U) Pirate and maritime crime activity in West Africa waters is at a moderate level. One boarding and one attempted boarding were reported this past week.

A. (U) Details

- (U) Vessels Hijacked: No incidents to report.
- (U) Hijacking/Kidnapping Combination: No incidents to report.
- (U) Kidnapping: No incidents to report.

(U) Vessels Boarded:

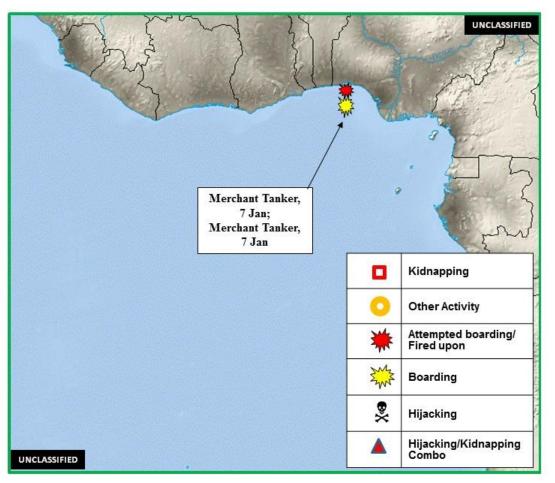
1. (U) NIGERIA: On 7 January, 2019, two robbers with plastic hoses boarded an anchored tanker during STS operations near position 06:16N – 003:20E, Lagos STS Anchorage. They connected the hoses to the forward cargo tanks and attempted to steal cargo. Duty crewman saw the robbers and raised the alarm resulting in the robbers escaping. The incident was immediately reported to the Nigerian Navy patrol boat who came to the location and carried out a check on the surrounding waters. Nothing reported stolen. (IMB)

(U) Vessels Fired Upon/Attempted Boarding/Attack:

1. (U) NIGERIA: On 7 January. 2019, five robbers in a small skiff came alongside an anchored product tanker and threw two ropes attached with hooks onto the tanker's railing. The ship was anchored near position 06:15N – 003:12E, Lagos Secure Anchorage Area. A duty crewman on routine rounds heard voices near the bow and noticed the hooks and the skiff. Alarm was raised. Non-essential crew members mustered in the citadel. Master requested assistance from the Nigerian Navy patrol boat in the area which immediately responded. Hearing the alarm, the robbers moved away. The patrol boat searched the waters around the tanker. (IMB)

(U) Other Activity: No incidents to report.

B. (U) Incident Disposition



(U) Figure 3. Gulf of Guinea Piracy and Maritime Crime Activity, 3 - 9 January 2019

C. (U) Tabulated Data for Gulf of Guinea Activity

UNCLASSIFIED

(U) Table 2.

(U) Summary of Gulf of Guinea Piracy Events*

Vessels	This Week	Last Week	Jan 2019	Dec 2018	2019	2018	2017	2016	2015	
Hijacked	0	0	0	0	0	6	2	0	2	
Kidnapping	0	1	1	0	1	28	30	26	23	
Hijacking/Kidnapping Combination	0	0	0	0	0	4	0	3	0	
Boarding	1	0	1	2	1	64	53	39	29	
Fired Upon/Attempted Boarding	1	0	1	2	1	44	35	54	40	
Total	2	1	3	4	3	146	120	122	94	
							U	NCLAS	SIFIED	

(U) Table 2 is a summary of piracy events that have occurred this week, this month, and current/prior years. * Militant activity is no longer listed in this table.

4. (U) Gulf of Guinea Weather Forecast for 10 - 16 January 2019

A. (U) GULF OF GUINEA: Southwest winds of 5 - 10 knots, and seas of 2 - 4 feet. **EXTENDED FORECAST:** Southwest winds of 5 - 10 knots, and seas of 3 - 5 feet.

B. (U) SYNOPTIC DISCUSSION: High pressure continues to dominate the weather in the region. Isolated thunderstorms and rain showers can be routinely expected along the West Africa coast.

5. (U) Southeast Asia - Piracy Events Over the Past Week

(U) Pirate and maritime crime activity in Southeast Asia waters is at a low level. Late reporting was received about a boarding from the previous week, with no further information available. One tanker was reported as missing this past week.

A. (U) Details

(U) Vessels Hijacked: No incidents to report.

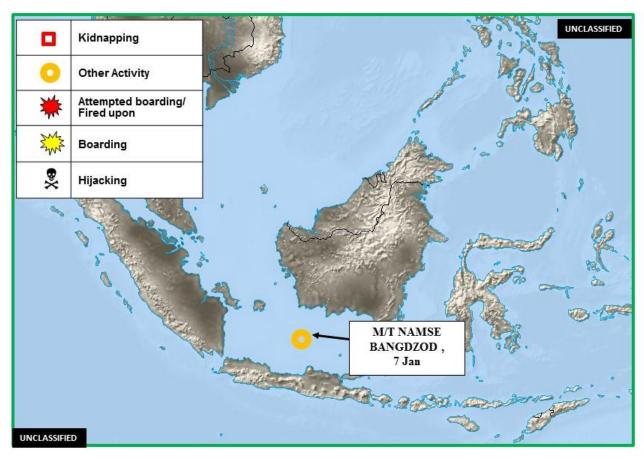
(U) Kidnapping: No incidents to report.

- (U) Vessels Boarded: No incidents to report.
- (U) Vessels Fired Upon/Attempted Boarding/Attack: No incidents to report.

(U) Other Activity:

1. (U) INDONESIA: On 7 January, 2019, officials declared M/T NAMSE BANGDZOD is missing. On 28 December, 2018, the ship loaded palm oil and left Sampit, southern Kalimantan, bound for Jakarta. A large-scale search across the Java Sea has not yielded results, according to officials. Reportedly, there was brief AIS activity on 6 January, 2019, but no conclusive evidence of the ship's location has been found. (www.fleetmon.com; www.thejakartapost.com)

B. (U) Incident Disposition



(U) Figure 4. Southeast Asia Piracy and Maritime Crime Activity, 3 - 9 January 2019

C. (U) Tabulated Data for Southeast Asia Activity

(U) Table 3.									
(U) Summary of Southeast Asia Piracy Events									
Vessels	This Week	Last Week	Jan 2019	Dec 2018	2019	2018	2017	2016	2015
Attacks, Boardings, Attempted Boardings	0	1	1	7	1	82	90	96	238
Hijackings	0	0	0	0	0	1	3	2	16
Kidnappings	0	0	0	1	0	3	4	19	0
Total	0	1	1	8	1	86	97	117	254

(U) Table 3 is a summary of piracy events that have occurred this week, this month, and current/prior years. This table includes incidents not described in this product line.

6. (U) Southeast Asia Weather Forecast for 10 - 16 January 2019

- **A. (U) SOUTHERN SOUTH CHINA SEA:** Northeast winds of 15 20 knots, gusting to 25 knots, and seas of 6 8 feet. **EXTENDED FORECAST:** Southeast winds of 10 15 knots, and seas of 3 5 feet.
- **B. (U) MALACCA STRAIT:** East-northeast winds of 10 15 knots, and seas of 1 3 feet in the northern Strait; with northeast winds of 10 15 knots, and seas of 1 3 feet in the southern Strait. **EXTENDED FORECAST:** Northwest winds of 10 15 knots, and seas of 1 3 feet in the northern Strait; with southerly winds of 5 10 knots, and seas of 1 3 feet in the southern Strait.
- **C. (U) ANDAMAN SEA:** Southeast winds of 10 15 knots, and seas of 2 4 feet in the northern section; with southeast winds of 10 15 knots, and seas of 2 4 feet in the southern section. **EXTENDED FORECAST**: Southerly winds of 10 15 knots, and seas of 3 5 feet in the northern section; with southerly winds of 10 15 knots, and seas of 4 6 feet in the southern section.
- **D. (U) SOUTHERN SULU SEA NORTHERN CELEBES SEA:** Light and variable winds of 5 10 knots, and seas of 1 2 feet. **EXTENDED FORECAST:** Light and variable winds of 5 10 knots, and seas of 1 2 feet.
- **E. (U) SURFACE CURRENTS:** Currents in the southern South China Sea, Malacca Strait, and Andaman Sea are generally less than 1 knot with a few areas in the southern South China Sea averaging 1 knot.
- **F. (U) SYNOPTIC DISCUSSION:** Expect strong gusts in and around scattered thunderstorms, throughout the Malacca Strait and the Andaman Sea due to funneling effects and daytime heating.

(U) Appendix

(U) Terminology and References

(U) This appendix is provided to promote consistent use of accurate terms of reference in reporting, and it also identifies those references that were used to gather the information contained in this report. Please note that these terms relate to observable activity, are independent of target vessel status, and exclude actions by governmental powers in lawful pursuit of their authority.

(U) Terms of Reference

- (U) The following terms have been adopted to describe the range of criminal anti-shipping activity and impediments to safe navigation in our worldwide reporting and analysis:
- **(U) Attempted Boarding** Close approach or hull-to-hull contact with report that boarding paraphernalia were employed or visible in the approaching boat.
- (U) Blocking Hampering safe navigation, docking, or undocking of a vessel as a means of protest.
- **(U) Boarding** Unauthorized embarkation of a vessel by persons not part of its complement without successfully taking control of the vessel.
- (U) Fired Upon Weapons discharged at or toward a vessel.
- (U) Hijacking Unauthorized seizure and retention of a vessel by persons not part of its complement.
- (U) Kidnapping Unauthorized forcible removal of persons belonging to the vessel from it.
- (U) Robbery Theft from a vessel or from persons aboard the vessel.
- (U) Suspicious Approach All other unexplained activity in close proximity by an unknown vessel.
- (U) Piracy Levels
 - (U) High: 5 or more piracy incidents in this one-week period.
 - (U) Moderate: 2 4 piracy incidents in this one-week period.
 - (U) Low: 0 1 piracy incidents in this one-week period.

(U) Sourcing

- (U) Information contained in this report is derived through direct reporting and analysis of reports from the following agencies and commercial sources:
 - Agence France Presse (AFP)
 - Associated Press (AP)
 - BBC News
 - DNK Intelligence & Operations Centre (DNK IOC)
 - EU Naval Forces (EU)
 - International Maritime Bureau (IMB), London and Kuala Lumpur

UNCLASSIFIED

- International Maritime Organization (IMO), London
- Lloyd's
- Maritime Administration (MARAD), U.S.
- Maritime Security Centre Horn of Africa (MSCHOA)
- Marine Domain Awareness for Trade Gulf of Guinea (MDAT- GoG)
- National Geospatial-Intelligence Agency (NGA), Navigation Safety System
- Noonsite.com (Noonsite), website
- Overseas Security Advisory Council (OSAC)
- Regional Cooperation Agreement on Combating Piracy and Armed Robbery against Ships in Asia, Information Sharing Center (ReCAAP ISC)
- Reuters
- Royal Australian Navy (RAN)
- Royal New Zealand Navy (RNZN)
- The Maritime Executive (website)
- United Kingdom Maritime Trade Organization (UKMTO)
- United Press International (UPI)
- U.S. Coast Guard (USCG)

(U) **ICOD**: 9 January 2019

(U) The PAWW and WTS Reports are posted each week on the ONI Intel Portal and can be found at: http://www.oni.navy.mil/Intelligence-Community/Piracy